White City Water
Improvement District
Meeting of the
Staff Planning /
Board of Trustees

February 19, 2025 5:00 p.m.

WHITE CITY WATER IMPROVEMENT DISTRICT BOARD OF TRUSTEES

999 East Galena Drive Sandy, Utah 84094 Wednesday, February 19, 2025 5:00 P.M.

AGENDA

This meeting will not have a virtual/electronic component. Those interested in participating will need to attend personally or make other arrangements.

Portions of the meetings may be closed for reasons allowed by statute. Motions relating to any of the items listed below, including final action, may be taken.

5:00 p.m. - PLANNING MEETING

- 1. Call to Order and Determination of Quorum
- 2. Sunrise Engineering Report -- Cliff Linford
 - Status of Highland Dr South Pipeline Project
 - Status of Water Rates for Water Systems
 - Approval of Groundwater Aquifer Designation
 - General Engineering
- 3. Manager Reports

Operations Manager Report

- General Repair and Maintenance Update
- Onyx Ln Leak

Assistant General Manager's Report

- Newsletter Deadline February 25, 2025
- Water Rights Change Applications Approval

General Manager's Report

- Legislative Report
- Newsletter Ideas
- Transition Status re WCWID Management
- 4. Close Planning Meeting

Notice of Special Accommodation During Public Meetings: In Compliance with the Americans with Disabilities Act, individuals needing special accommodations during this meeting should notify the office at 801-571-3991 at least three days prior to the meeting.

OPEN BOARD OF TRUSTEES MEETING

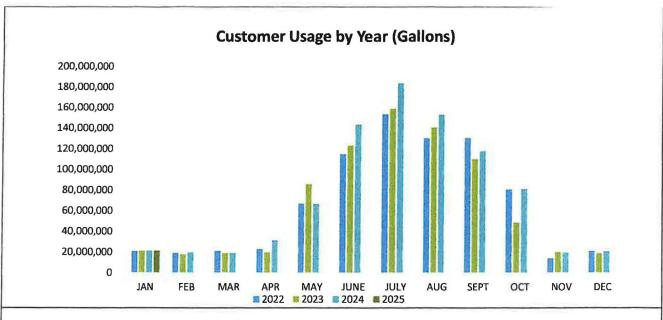
- 1. Call to Order and Determination of Quorum
- 2. Public Comment

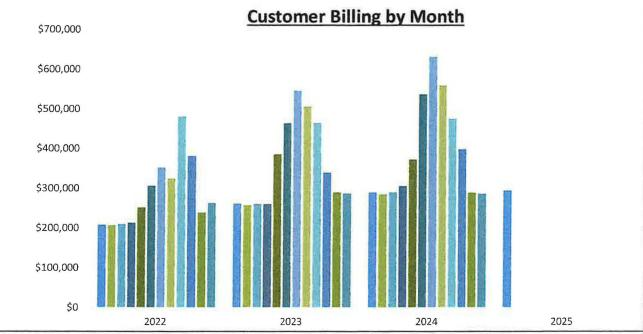
Any person wishing to comment on non-public hearing matters or other water system issues, may do so by coming to the table and giving their name and address for the record. Comments should be limited to 3 minutes, unless additional time is granted by the Chair.

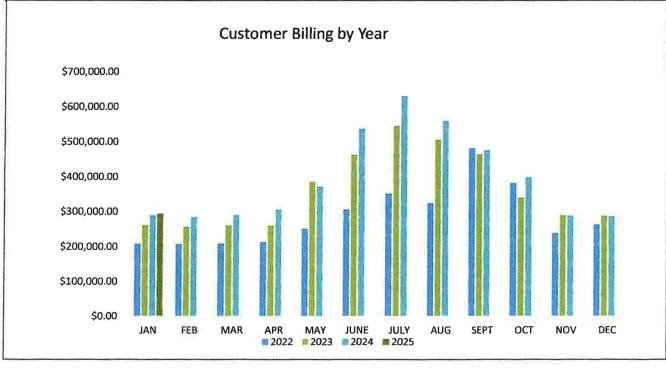
- 3. Approval of Minutes of January 15, 2025
- 4. Accountant/Financial Report
 - Year to Date Report for December 2024
 - Year to Date Report for January 2025
 - Approval of January 2025 Expenses
- 5. General Managers Report

Upcoming Conferences, Seminars & Meetings:

- Rural Water Spring Conference February 25-28, 2025; St. George -Paulina, Christy, Bob, Cody, James, Ian
- Utah Water Users Conference-March 17-19, 2025; ST George-Paulina, Bob, Paul, Garry, Ryan
- 6. Closed Sessions, if needed as allowed under Utah Code Ann. 52-4-205
 - A. Discussion of the Character, Professional Competence or Physical or Mental Health of an Individual. (Utah Code Ann. 52-4-205)
 - B. Strategy sessions to discuss pending or reasonably imminent litigation. (Utah Code Ann. 52-4-205)
 - C. Strategy sessions to discuss the purchase, exchange, or lease of real property. (Utah Code Ann. 52-4-205)
 - D. Discussion regarding deployment of security, personnel, devices, or systems; and (Utah Code Ann. 52-4-205)
 - E. Investigative proceedings regarding allegations of criminal misconduct. (Utah Code Ann. 52-4-205)
- 7. Water System Issues
- 8. Suggested Items for Future Board Meetings.
- 9. Adjourn









State of Utah

DEPARTMENT OF NATURAL RESOURCES Division of Water Rights

JOEL FERRY

Executive Director

TERESA WILHELMSEN
State Engineer Division Director

FEB 1 0 2025

ORDER OF THE STATE ENGINEER

For Permanent Change Application Number 57-8549 (a51965)

Permanent Change Application Number 57-8549 (a51965) in the name of White City Water Improvement District was filed on July 25, 2024, to change the points of diversion for 4.31 cubic feet per second (cfs) of water as evidenced by Water Right Numbers 57-8549 and 57-8557. Heretofore, the water has been diverted from the following points:

- Well South 600 feet West 1377 feet from the E¼ Corner of Section 9, T3S, R1E, SLB&M (existing 20-inch well, 1015 feet deep)
- 2) Well North 103 feet East 1231 feet from the W¼ Corner of Section 10, T3S, R1E, SLB&M (existing 20-inch well, 1140 feet deep)
- 3) Well North 260 feet East 2840 feet from the W1/4 Corner of Section 8, T3S, R1E, SLB&M (existing 16-inch well, 723 feet deep)
- 4) Well South 790 feet West 890 feet from the NE Corner of Section 17, T3S, R1E, SLB&M (existing 16-inch well, 1120 feet deep)

The water has been used for the following purpose:

- 1) Municipal Sandy year round
- 2) Municipal White City Water Improvement District year round

The water has been used in all or a portion of:

- 1) Service Area of Sandy City
- 2) Service Area of White City Water Improvement District

Hereafter, it is proposed to divert 3122.7 acre-feet of water from points of diversion changed to:

- 1) Well South 47 feet East 1987 feet from the NW Corner of Section 8, T3S, R1E, SLB&M (16-inch well, 915 feet deep)
- 2) Well South 790 feet West 890 feet from the NE Corner of Section 17, T3S, R1E, SLB&M (16-inch well, 1120 feet deep)
- 3) Well South 165 feet East 291 feet from the N¼ Corner of Section 17, T3S, R1E, SLB&M (16-inch well, 515 feet deep)
- Well North 10 feet West 796 feet from the E¼ Corner of Section 8, T3S, R1E, SLB&M (16-inch well, 863 feet deep)
- 5) Well North 260 feet East 2840 feet from the W1/4 Corner of Section 8, T3S, R1E, SLB&M (16-inch well, 723 feet deep)
- 6) Well South 723 feet West 1275 feet from the NE Corner of Section 9, T3S, R1E, SLB&M (20-inch well, 950 feet deep)

- 7) Well North 103 feet East 1213 feet from the W1/4 Corner of Section 10, T3S, R1E, SLB&M (20-inch well, 1140 feet deep)
- 8) Well South 46 feet East 2532 feet from the W1/4 Corner of Section 8, T3S, R1E, SLB&M (16-inch well, 606 feet dcep)

The nature of use will remain the same as heretofore.

The place of use of the water will remain the same as heretofore.

Notice of the change application was published in the <u>Descret News</u> on August 16 and 23, 2024. No protests were received.

The proposed hereafter quantity of water of 3,122.7 acre-feet exceeds the heretofore 4.31 cfs. 4.31 cfs converts to a volume of 3,120.3 acre-feet. Water right 57-8557 is a segregated portion of 57-8549, and 57-8549 was segregated from 57-2338; both 57-8549 and 57-8557 are relevant to this application. The contributions of these rights are summarized in the table below.

Water Right Number	Flow in CFS	Equivalent Acre-Feet
57-8549	3.642	2,636.7
57-8557	0.668	483.6
Total	4.31	3,120.3

These rights were segregated from 57-2388 prior to the parent right being certificated. The original application to appropriate was for year-round municipal use, which has historically allowed 100% depletion; therefore, this change application should be limited by the diversion, and the depletion will be limited on the certificate following the proof of beneficial use.

On June 25, 2002, the Salt Lake Valley Groundwater Management Plan was implemented. The intent of the plan is to provide specific management guidelines under the statutory provisions of Title 73 of the Utah Code. Because of the over-appropriation of the water resources within the Salt Lake Valley and to ensure no impairment of existing rights will occur, the plan directs that all applications proposing a new diversion from the principal aquifer will be rejected. This change meets the conditions set forth by the plan to be considered for approval.

The volume in acre-feet is calculated by multiplying the flow in cfs by 723.97 acre-feet per year/cfs (3,600 seconds per hour x 24 hours per day x 365 days per year / 43,560 square-feet)

In evaluating the various elements of the underlying rights, it is not the intention of the State Engineer to adjudicate the extent of these rights, but rather to provide sufficient definition of the rights to assure that other vested rights are not impaired by the change and/or no enlargement occurs.

It is, therefore, **ORDERED** and Permanent Change Application Number 57-8549 (a51965) is hereby **APPROVED** subject to prior rights and the following conditions:

- 1) Water use under this approval shall be limited to the <u>maximum</u> annual diversion allowance of 3,120.3 acre-feet of water for municipal use.
- 2) Upon filing proof of beneficial use, White City Water Improvement District shall provide data quantifying the depletion resulting from municipal use.
- 3) The applicant shall install and maintain measuring and totalizing recording devices to meter all water diverted from all sources pertaining to this application and shall annually report this data to the Division of Water Rights Water Use Program.
- 4) Inasmuch as this application seeks to divert water from numerous points of diversion, it is necessary that detailed information be provided to the State Engineer to show which sources of supply are actually developed and used and the extent of their usage under this application. Upon the submission of proof, as required by Utah Code § 73-3-16, the applicant must identify every source of water used under this application and the amount of water used from that source. The proof must also show the capacity of the sources of supply and demonstrate that each source can provide the water claimed to be diverted under this right as well as all other water rights which may be approved to be diverted from those sources.
- 5) Whereas this Change Application has been filed to entirely replace and supersede prior approved Change Application Numbers 57-8549 (a40592) and 57-8557 (a38485), with this approval those prior applications are considered to have been WITHDRAWN.

The State Engineer has statutory responsibility to create and maintain water right records based on an administrative process outlined in statute. The State Engineer is not authorized by statute to adjudicate water right title or the validity of established water rights. It is noted that failure to exercise a water right within the statutory period could render all or a portion of a water right invalid through forfeiture. Parties who wish to challenge the validity of a water right are advised that a declaration of forfeiture is a judicial action and the courts are available to pursue such suits (Utah Code § 73-1-4).

As noted, this approval is granted subject to prior rights. The applicant shall be liable to mitigate or provide compensation for any impairment of or interference with prior rights as such may be stipulated among parties or decreed by a court of competent jurisdiction.

This approval is limited to the rights to divert and beneficially use water and does not grant any rights of access to, or use of land or facilities not owned by the applicant.

The applicant is strongly cautioned that other permits may be required before any development of this application can begin and it is the responsibility of the applicant to determine the applicability of and acquisition of such permits. Once all other permits have been acquired, this is your authority to develop the water under the above referenced application which under Utah Code §§ 73-3-10 and 73-3-12, must be diligently prosecuted to completion. The water must be put to beneficial use and proof must be filed on or before **August 31, 2030**, or a request for extension of time must be acceptably filed and subsequently approved; otherwise, the application will be lapsed.

Proof of beneficial use is evidence to the State Engineer that the water has been fully placed to its intended beneficial use. By law, it must be prepared by a registered engineer or land surveyor, who will certify to the location, uses, and extent of your water right. Upon the submission of proof as required by Utah Code § 73-3-16, for this application, the applicant must identify every source of water used under this application and the amount of water used from that source. The proof must also show the capacity of the sources of supply and demonstrate that each source can provide the water claimed to be diverted under this right as well as all other water rights, which may be approved to be diverted from those sources.

Failure on your part to comply with the requirements of the applicable statutes may result in the lapsing of this change application.

It is the applicant's responsibility to maintain a current address with this office and to update ownership of their water right. Please notify this office immediately of any change of address or for assistance in updating ownership. Additionally, if ownership of this water right or the property with which it is associated changes, the records of the Division of Water Rights should be updated. For assistance in updating title to the water right please contact the Division at the phone number below.

Your contact with this office, should you need it, is with the Utah Lake/Jordan River Regional Office in Salt Lake City. The telephone number is (801) 538-7240.

This Order is subject to the provisions of Utah Admin. Code R655-6-17 of the Division of Water Rights and to Utah Code §§ 63G-4-302, 63G-4-402, and 73-3-14 which provide for filing either a Request for Reconsideration with the State Engineer or for judicial review with the appropriate District Court. A Request for Reconsideration must be filed in writing with the State Engineer within 20 days of the date of this Order. The written request shall be filed in-person, by mail, or electronically. If the request is filed electronically, it shall be submitted to: waterrights@utah.gov, which is the authorized general email for the Division. However, a Request for Reconsideration is not a prerequisite to filing for judicial review. A petition for judicial review must be filed within 30 days after the date of this Order or, if a Request for Reconsideration has been filed, within 30 days after the date the Request for Reconsideration is denied. A Request for Reconsideration is considered denied when no action is taken 20 days after the Request is filed.

Dated this 10 day of FEBRUARY, 2024

For Teresa Wilhelmsen, P.E., State Engineer

Mailed a copy of the foregoing Order this 10 day of FEBRUARY, 2024 to:

White City Water Improvement District 999 East 9800 South Sandy UT 84094 Division of Water Rights Water Use Program

Garrett Hayes, Applications/Records Secretary



State of Utah

DEPARTMENT OF NATURAL RESOURCES Division of Water Rights

JOEL FERRY
Executive Director

TERESA WILHELMSEN
State Engineer Division Director

ORDER OF THE STATE ENGINEER

FEB 1 0 2025

For Permanent Change Application Number 57-2034 (a51966)

Permanent Change Application Number 57-2034 (a51966) in the names of White City Water Company Inc was filed on July 25, 2024, to change the points of diversion, places of use, and uses for 20.19 cubic feet per second (cfs) or 5258.0 acre-feet of water as evidenced by Water Right Numbers 57-2034, 57-2232, 57-2388, 57-2478, 57-2500, 57-2501, 57-2541, 57-8548, 57-8550, and 57-8768. Heretofore, the water has been diverted from the following points:

- Well North 10 feet West 796 feet from the E¼ Corner of Section 8, T3S, R1E, SLB&M (16-inch well, 863 feet deep)
- 2) Well North 170 feet East 2840 feet from the W¼ Corner of Section 8, T3S, R1E, SLB&M (16-inch well, 630 feet deep)
- 3) Well South 198 feet East 300 feet from the N¼ Corner of Section 17, T3S, R1E, SLB&M (16-inch well, 415 feet deep)
- 4) Well South 626 feet West 1363 feet from the E¼ Corner of Section 9, T3S, R1E, SLB&M (20-inch well, 1015 feet deep)
- 5) Well North 103 feet East 1231 feet from the W1/4 Corner of Section 10, T3S, R1E, SLB&M (existing 20-inch well, 1140 feet deep)
- 6) Well South 47 feet East 1987 feet from the NW Corner of Section 8, T3S, R1E, SLB&M (existing 16-inch well, 915 feet deep)
- 7) Well South 1660 feet East 75 feet from the NW Corner of Section 8, T3S, R1E, SLB&M (existing 16-inch well, 1110 feet deep)
- 8) Well South 46 feet East 2532 feet from the W¼ Corner of Section 8, T3S, R1E, SLB&M (existing 16-inch well, 606 feet deep)
- 9) Well North 260 feet East 2840 feet from the W¼ Corner of Section 8, T3S, R1E, SLB&M (existing 16-inch well, 723 feet deep)
- 10) Well South 723 feet West 1275 feet from the NE Corner of Section 9, T3S, R1E, SLB&M (existing 20-inch well, 950 feet deep)
- 11) Well South 790 feet West 890 feet from the NE Corner of Section 17, T3S, R1E, SLB&M (16-inch well, 1123 feet dccp)
- 12) Well South 165 feet East 219 feet from the N¼ Corner of Section 17, T3S, R1E, SLB&M (16-inch well, 515 feet deep)

The water has been used for the following purposes:

 Irrigation - Sole Supply: 565.0 acres, Group Total: 565.0 acres, from April 1 to October 31

Page 2

- 2) Domestic Sole Supply: 3353.0 equivalent domestic units (EDU), Group Total: 3353.0 EDU, year round
- 3) Municipal White City Water Improvement District year round
- 4) Other Municipal Type Uses, year round

The water has been used in all or portions of:

1) Sections 8, 9, 10, 16, & 17, T3S, R1E, SLB&M

Hereafter, it is proposed to divert 5258.0 acre-feet of water from points of diversion changed to:

- 1) Well South 165 feet East 291 feet from the N¼ Corner of Section 17, T3S, R1E, SLB&M (16-inch well, 515 feet deep)
- 2) Well South 47 feet East 1987 feet from the NW Corner of Section 8, T3S, R1E, SLB&M (16-inch well, 915 feet deep)
- 3) Well South 790 feet West 890 feet from the NE Corner of Section 17, T3S, R1E, SLB&M (16-inch well, 1120 feet deep)
- 4) Well North 10 feet West 796 feet from the E¼ Corner of Section 8, T3S, R1E, SLB&M (16-inch well, 863 feet deep)
- 5) Well South 46 feet East 2532 feet from the W¼ Corner of Section 8, T3S, R1E, SLB&M (16-inch well, 606 feet deep)
- 6) Well North 260 feet East 2840 feet from the W1/4 Corner of Section 8, T3S, R1E, SLB&M (16-inch well, 723 feet deep)
- 7) Well South 723 feet West 1275 feet from the NE Corner of Section 9, T3S, R1E, SLB&M (20-inch well, 950 feet deep)
- 8) Well North 103 feet East 1213 feet from the W¼ Corner of Section 10, T3S, R1E, SLB&M (20-inch well, 1140 feet deep)

The water is to be used for:

- 1) Municipal Sandy year round
- 2) Municipal White City Water Improvement District year round

Notice of the change application was published in the <u>Descret News</u> on August 16 and 23, 2024. No protests were received.

The following table summarizes the contribution of each water right to this change application; the municipal use is evaluated as 100% consumptive for all rights:

ORDER OF THE STATE ENGINEER Permanent Change Application Number 57-2034 (a51966) Page 3

	Irriga	tion ¹	Dom	nestic	Municipal	То	tals
Water Right Number	Diversion (acre-feet)	Depletion (acre-feet)	Diversion (acre-feet)	Depletion (acre-feet)	Diversion/ Depletion (acre-feet)	Diversion (acre-feet)	Depletion (acre-feet)
57-2034	169.6	71.91	91.8	18.36	38.4	299.8	128.67
57-2232	603.15	255.74	329.4	65.88	132.58	1065.13	454.20
57-2388	483.8	205.13	264.15	52.83	106.35	854.3	364.31
57-2478	505.9	214.50	276.3	55.26	111.21	893.41	380.97
57-2500	12.95	5.49	4.5	0,9	24.28	41.73	30.67
57-2501	441.8	187.32	241.2	48.24	97.13	780.13	332.69
57-2541	441.8	187,32	241.2	48.24	97.13	780.13	332.69
57-8548	58.9	24.97	21.15	4.23	110.24	190.29	139.44
57-8550	70.3	29.81	25,2	5.04	131.61	227.11	166.46
57-8768	38.9	16.49	13.95	2.79	72.84	125.69	92.12
Totals	2,827.1	1,198.69	1,508.85	301.77	921.77	5,257.72	2,422.23

On June 25, 2002, the Salt Lake Valley Groundwater Management Plan was implemented. The intent of the plan is to provide specific management guidelines under the statutory provisions of Title 73 of the Utah Code. Because of the over-appropriation of the water resources within the Salt Lake Valley and to ensure no impairment of existing rights will occur, the plan directs that all applications proposing a new diversion from the principal aquifer will be rejected. This change meets the conditions set forth by the plan to be considered for approval.

In evaluating the various elements of the underlying rights, it is not the intention of the State Engineer to adjudicate the extent of these rights, but rather to provide sufficient definition of the rights to assure that other vested rights are not impaired by the change and/or no enlargement occurs.

¹ Consumptive Use of Irrigated Crops in Utah, Research Report 145, Utah Agricultural Experiment Station, Utah State University, Logan, Utah, October, 1994, Table 25, Salt Lake City Airport Station. The benchmark crop for the referenced calculation is alfalfa, the most typical and consumptive crop evaluated in the study (25.46 inches or 2.12 feet / 5.0 acre-feet duty = 42.4%).

It is, therefore, **ORDERED** and Permanent Change Application Number 57-2034 (a51966) is hereby **APPROVED** subject to prior rights and the following conditions:

- Water use under this approval shall be limited to the <u>maximum</u> annual diversion allowance of 5,257.72 acre-feet of water for municipal use with an associated <u>maximum</u> annual depletion allowance of 2,422.23 acre-feet of water for year-round municipal use. The applicant shall maintain records demonstrating the depletion allowance is not being exceeded.
- 2) To accommodate the approval of this permanent change application, the diversion of 20.19 cfs or 5258.0 acre-feet of water to be used for irrigation of 565.0 acres from April 1 to October 31; year-round, indoor, domestic requirements of 3353.0 EDU; year-round municipal use within the service area of White City Water Improvement District; and year-round other purposes (Municipal Type Uses) at the historical points of diversion and places of use must cease.
- 3) The applicants shall install and maintain measuring and totalizing recording devices to meter all water diverted from all sources pertaining to this application and shall annually report this data to the Division of Water Rights Water Use Program.
- 4) Inasmuch as this application seeks to divert water from numerous points of diversion, it is necessary that detailed information be provided to the State Engineer to show which sources of supply are actually developed and used and the extent of their usage under this application. Upon the submission of proof, as required by Utah Code § 73-3-16, the applicant must identify every source of water used under this application and the amount of water used from that source. The proof must also show the capacity of the sources of supply and demonstrate that each source can provide the water claimed to be diverted under this right as well as all other water rights which may be approved to be diverted from those sources.
- 5) Whereas this Change Application has been filed to entirely replace and supersede prior approved Change Application Numbers 57-2388 (a41629), 57-2478 (a24594), 57-2541 (a32675), and 57-8768 (a29148), with this approval these prior applications are considered to have been WITHDRAWN.
- 6) Inasmuch as this change application leaves the historical wells without a valid water right, the historical wells must be permanently abandoned and sealed according to the requirements of R655-4-14 of The Administrative Rules for Water Well Drillers. The following wells must be abandoned as part of this approval:

- a) Well South 1660 feet East 75 feet from the NW Corner of Section 8, T3S, R1E, SLB&M (existing 16-inch well, 1110 feet deep)
- b) Well South 165 feet East 219 feet from the N¼ Corner of Section 17, T3S, R1E, SLB&M (16-inch well, 515 feet deep)

The State Engineer has statutory responsibility to create and maintain water right records based on an administrative process outlined in statute. The State Engineer is not authorized by statute to adjudicate water right title or the validity of established water rights. It is noted that failure to exercise a water right within the statutory period could render all or a portion of a water right invalid through forfeiture. Parties who wish to challenge the validity of a water right are advised that a declaration of forfeiture is a judicial action and the courts are available to pursue such suits (Utah Code § 73-1-4).

As noted, this approval is granted subject to prior rights. The applicants shall be liable to mitigate or provide compensation for any impairment of or interference with prior rights as such may be stipulated among parties or decreed by a court of competent jurisdiction.

This approval is limited to the rights to divert and beneficially use water and does not grant any rights of access to, or use of land or facilities not owned by the applicants.

The applicants are strongly cautioned that other permits may be required before any development of this application can begin and it is the responsibility of the applicants to determine the applicability of and acquisition of such permits. Once all other permits have been acquired, this is your authority to develop the water under the above referenced application which under Utah Code §§ 73-3-10 and 73-3-12, must be diligently prosecuted to completion. The water must be put to beneficial use and proof must be filed on or before **February 28, 2032**, or a request for extension of time must be acceptably filed and subsequently approved; otherwise, the application will be lapsed.

Proof of beneficial use is evidence to the State Engineer that the water has been fully placed to its intended beneficial use. By law, it must be prepared by a registered engineer or land surveyor, who will certify to the location, uses, and extent of your water right. Upon the submission of proof as required by Utah Code § 73-3-16, for this application, the applicants must identify every source of water used under this application and the amount of water used from that source. The proof must also show the capacity of the sources of supply and demonstrate that each source can provide the water claimed to be diverted under this right as well as all other water rights, which may be approved to be diverted from those sources.

Failure on your part to comply with the requirements of the applicable statutes may result in the lapsing of this change application.

It is the applicant's responsibility to maintain a current address with this office and to update ownership of their water right. Please notify this office immediately of any change of address or for assistance in updating ownership. Additionally, if ownership of this water right or the property with which it is associated changes, the records of the Division of Water Rights should be updated. For assistance in updating title to the water right please contact the Division at the phone number below.

Your contact with this office, should you need it, is with the Utah Lake/Jordan River Regional Office in Salt Lake City. The telephone number is (801) 538-7240.

This Order is subject to the provisions of Utah Admin. Code R655-6-17 of the Division of Water Rights and to Utah Code §§ 63G-4-302, 63G-4-402, and 73-3-14 which provide for filing either a Request for Reconsideration with the State Engineer or for judicial review with the appropriate District Court. A Request for Reconsideration must be filed in writing with the State Engineer within 20 days of the date of this Order. The written request shall be filed in-person, by mail, or electronically. If the request is filed electronically, it shall be submitted to: waterrights@utah.gov, which is the authorized general email for the Division. However, a Request for Reconsideration is not a prerequisite to filing for judicial review. A petition for judicial review must be filed within 30 days after the date of this Order or, if a Request for Reconsideration has been filed, within 30 days after the date the Request for Reconsideration is denied. A Request for Reconsideration is considered denied when no action is taken 20 days after the Request is filed.

Dated this 10 day of FEBRUARY, 2024

For Teresa Wilhelmsen, P.E., State Engineer

Mailed a copy of the foregoing Order this 10 day of FEBRUARY, 2024 to:

White City Water Company Inc of the White City Water Improvement District Water Use Program 999 East Galena Drive Sandy UT 84094

Division of Water Rights

Garrett Hayes, Applications/Records Secretary

WHITE CITY WATER IMPROVEMENT DISTRICT BOARD OF TRUSTEES

Planning Committee
District Office
999 Galena Drive
Sandy, UT
Wednesday, January 15, 2025

Members

Present: Paulina Flint, Chair; Bob Johansen, Vice Chair; Christy Seiger-Webster, Clerk;

Cody Cutler

Members

Excused: Garry True, Treasurer

Others

Present: Paul Ashton, Sue Dean, Ryan Johnson, Cliff Linford, James Lucas

5:00 p.m. PLANNING COMMITTEE MEETING

1. <u>Call to Order and Determination of Quorum</u> The Board of Trustees Planning Committee meeting was called to order by Chair Paulina Flint on Wednesday, January 15, 2025 at the District Office at 5:00 p.m. It was determined a quorum was present, with Mr. True excused.

2. Sunrise Engineering Report

- Status of Highland Drive South Project Cliff Linford reported the survey has been completed and analyzed. There is a power line in the corridor which we need to locate. Sunrise has reached out to Rocky Mountain Power to verify the line and discuss relocating it within the corridor. Paulina stated she heard a report that a plan to build a bridge over Dimple Dell may be under discussion. Cliff or Alma will call Blue Stakes to locate the power lines. Paulina suggested Cliff also talk to UDOT regarding future plans.
- Status of Common Aquifer Cliff advised the EPA has accepted our study, and we now need State approval. We have a few items to work through. The EPA did break the aquifer into 2 separate zones. Wells 9 & 10 in the Upper zone, the rest in the lower zone.
- Tax Rate Comparison Cliff reported he has not yet completed the tax rate comparison. He will work on it for next month.
- General Engineering There were no General Engineering items to discuss. Paulina asked Cliff to look at and perhaps add franchise taxes and property value as part of his tax rate comparison. It was moved by Mr. Johansen, seconded by Mr. Cutler the Sunrise Engineering Report be accepted. The motion was approved with the following vote: Ms. Seiger-Webster and Flint, aye; Messrs. Cutler and Johansen, aye.

Planning Committee Wednesday, January 15, 2025

Manager Reports

Operations Manager Report

- 2024 Annual Water Usage Report James Lucas reported we produced 27.2 M gallons, billed 20.5M, for 6.7M unaccounted for in December. For the year, we produced 959 M gallons, billed 875 M, a difference of 8.79% unaccounted for,
- General Repair & Maintenance James reported 1 main break on Phlox last month. Operations staff have been changing out setter in the east zone, and are working on capital improvement meters, which should be finish in the next few weeks. Fire protection and fire flows were discussed and James reported all hydrants were dry tested last year. It was moved by Ms. Seiger-Webster, seconded by Mr. Johansen the Operations Manager Report be accepted. The notion was approved with the following vote: Messrs. Cutler and Johansen, aye; Ms. Seiger-Webster and Flint, aye.

Assistant General Manager Report

- Newsletter Deadline January 27, 2025 Ryan stated the deadline for input for the February newsletter is January 27, 2025. Please send suggestions to Ryan or Paul.
- Online Banking US Bank Ryan reviewed a recent hiccup with online banking services at US Bank for the District. He is working with them, and everything is up and running. We need to have serious checks and balances in place by the bank. It was noted there are other White City entities with accounts there. Paul and Ryan will continue to be in touch with the Bank.
 - Update on 30-Year Anniversary Celebration Ryan discussed the status of planning for the 30-Year celebration. Isabella's will provide catering services, Diamond Rental has been retained to provide tables. Invites will be sent in billing statements as well as on line. Additional invitations have been ordered and he would like to have any additional names by Friday. Hand-outs have been ordered, including totes, magnets with logo, lip balm, etc. which will also be used for Township Days. Event date is February 13, 2025. It was moved by Mr. Johansen, seconded by Mr. Cutler the Assistant General Manager Report be accepted. The motion was approved with the following vote: Ms. Flint and Seiger-Webster, aye; Messrs. Cutler and Johansen, aye.

General Manager Report

- Legislative Report- Paul reported the Legislature met for the first time on Tuesday, which was mostly ceremonial. They will begin work on bills almost immediately. 77 Bills have been numbered so far. Paul & Ryan are participating in lobby training.
- Lone Peak Water Company dba White City Water Company Paul summarized the Board of Directors and Shareholders meetings which were held earlier this evening. The Board of Directors were elected, and officers selected. Mr. Ashton briefly discussed various other matters.

Use of District Office by White City, Utah -Mr. Ashton discussed various issues related to confusion of some residents about the history and difference between White City, Utah and White City Water Improvement District. The City is considering possible construction of a building for their use, although WCWID is currently renting them space in the District Office Building for their meetings. - about 12 a year. Paulina provided some background information, and Paul suggested the map showing White City area and Sandy City be included in the next newsletter for residents information. Sandy City is growing rapidly, annexing 250 homes recently. We need to carefully point out that WCWID should not be confused with White City, Utah. Based on that, Mr. Ashton recommended the Board think about a possible change in name for WCWID to eliminate the confusion. We need to be involved in Sandy City annexation efforts to be sure they don't infringe on tank areas. The map defining where Sandy City is and where White City is should be included on the back of the newsletter. issues will be discussed again when Mr. True is available. moved by Mr. Cutler, seconded by Ms. Seiger-Webster the General Manager Report be accepted. The motion was approved with the following vote: Messrs. Cutler and Johansen, aye; Ms. Seiger-Webster and

Newsletter Ideas - There were no additional newsletter ideas.

4 Close Planning Committee Meeting

To Do White City Water Improvement District Planning Committee Wednesday January 15, 2025

- 1. Cliff will report on the status of the Highland Drive South Project IN PROCESS
- 2. Cliff will report on status of the Common Aquifer. -- COMPLETED
- 3. Cliff will review the status of Tax Rate Comparison with additions of property values and franchise taxes.. -- **COMPLETED**
- 4. Paul and Ryan will be in touch with U.S. Bank to be sure recent on-line issues are resolved and future checks and balances are in place. IN PROCESS
- 5. Map of what areas are White City and what areas are Sandy City to be included on the back page of the next newsletter **IN PROCESS**
- 6. Issues regarding confusion about White City Water Improvement District and White City, Utah, when Garry True is available. **IN PROCESS**

WHITE CITY WATER IMPROVEMENT DISTRICT BOARD OF TRUSTEES

District Office 999 Galena Drive

Sandy, UT Vedr sday, January 15, 2015

Members Present:

Paulina Flint, Chair; Bob Johansen, Vice Chair; Christy Seiger-Webster, Clerk;

Cody Cutler

Members

Excused: Garry True, Treasurer

Others

Present: Paul Ashton, Rori Andreason, Sue Dean, Ryan Johnson,

OPEN BOARD OF TRUSTEES MEETING

1 Call to Order and Determination of Quorum

The regular meeting of the White City Water Improvement District Board of Trustees was called to order by Chair Paulina Flint at 5:45 p.m. on Wednesday January 15, 2025. It was determined a quorum was present with Mr. True excused.

2, Swearing in of Paulina Flint, Robert Johansen, and Christy Seiger-Webster as elected trustees for WCWID 4 -year terms

The newly elected members of the White City Water Improvement District Board of Trustees were sworn-in by Rori Andreason: Paulina Flint, Bob Johansen, and Christy Seiger-Webster. Trustees will each serve a 4-year term.

Election of Officers

Ms. Seiger-Webster named the current officer of the Board of Trustees: Paulina Flint, Chair; Bob Johansen, Vice Chair; Garry True, Treasurer, Christy Seiger-Webster, Clerk, and Cody Cutler, Trustee. After discussion, it was moved by Ns, Seiger-Webster, seconded by Mr. Johansen, the current officer be retained in their positions. The motion was approved with the following vote: Messrs. Cutler and Johansen, aye; Ms. Flint and Seiger-Webster, aye.

4. Public Comment

No public comment has been received in person, in writing or electronically.

5. Approval of December 18, 2024 Minutes

After review It was moved by Ir. Johanse, seconded by Mr. Cut er the minutes of the White City Was: Improvement District Bears of Trust es of December 18, 2024 be approved. The mation was approved with the following vote: Messrs. Johansen and Cutler, aye; Ms. Seiger-Webster and Flint, aye.

6, Accountant/Financial Report

Ms. Flint stated Dave Sanderson is excused, and Ryan Johnson reported water use is down, which is typical for this time of year.

- Year to Date Report It was moved by Ms. Flint, seconded by Mr. Johansen the Year to Date report for December be deferred to the February meeting. The motion was approved with the following vote: Messrs. Cutler and Johansen, aye; Ms. Flint and Seiger-Webster, aye.
- December Expenses -After review, It was moved by Mr. Cutler, seconded by Ms. Seiger-Webster the December Expenses be approved. The motion was approved with the following vote: Ms. Seiger-Webster and Flint, aye; Messrs. Johansen and Cutler, aye.

7 General Manager Report

Upcoming Conferences, Seminars & Meetings

Mr. Ashton stated there are 2 meetings coming up, which are listed on the agenda. James and Ian will be going to Rural Water

- Rural Water Spring Conference February 25=228, 2025 St. George Paulina, Bob, . Christy, Cody
- Utah Water Users Conference Mary 17-19 -, 2025 St. George Paulina, Bob Paul, Garry?

Rooms have been arranged. Ms. Flint noted her credit card has already been charged the full amount in advance of The Utah Water Users meeting. Ryan will work on it. It was suggested by Ms. Flint that Ryan also attend Utah Water Users. It was moved by Mr. Johansen, seconded by Ms. Seiger-Webster the General Manager Report be accepted. The motion was approved with the following vote: Messrs. Cutler and Johansen, aye; Ms. Seiger-Webster and Flint, aye.

8. Closed Session, if necessary, as allowed under Utah Code 52-4-205

There were no Closed Session items for discussion.

A. Discussion of the Character, Professional Competence or physical or mental health of an individual (Under Utah Code 52-205

- B. Strate, Session to discuss pending our easonable immediate in (Under Utah Code 2-205)
- C. Strate: v Sess on to discuss the purglass, exchange or lease of r al property. (Under Utah Code 2-205
- D Discussion regarding the deployment of security, personnel, devices or systems, (Under Utah Code 52-205 and
- E Investigative proceedings regarding allegations of criminal conduct (Under Utah Code 52-205 ct.

9. Water System Issues

There were no Water System Issues for discussion.

10. Suggested Items for Future Board Meetings

Mr. Ashton suggested the Board talk about a possible Retreat after the Legislative Session.

11. Adjourn

It was moved by Mr. Johansen the meeting adjourn.

Respectfully submitted.

Approved,

Susan A. Dean, Secretary

Paulina F. Flint, Chair

To Do's White City Water Improvement District Board of Trustees Wednesday January 15, 2025

- 1. Dave Sanderson to review December Year to Date Report at February meeting.—IN **PROCESS**
- 2. Ryan will register to attend Utah Water Users Conference March 17-19, 2025 -- **COMPLETED**

WHITE CITY WATER (DISTRICT) BALANCE SHEET JANUARY 31, 2025

	ASSETS					
51-1111	CASH - US BANK CHECKING ACCT		(86,066.87)		
	XPRESS BILL PAY CLEARING		i	34,385.27)		
	CASH CLEARING - UTILITIES		i	2,629.57)		
	PTIF #5822 RW FUND			84.88		
	PTIF #5507 OPERATING FUND		(61,082.04)		
	PTIF #1454 CAPITAL RESERVE		,	3,079.24		
	PTIF #4779 CAPITAL IMPROVEMENT			5,830.54		
51-1159	2020 BOND DEBT 248891000			20,530.16		
51-1161	2020 BOND DEBT RES 248891001			14,882.05		
51-1180	2021 BOND DEBT #221884000			83,423.02		
51-1181	2021 BOND SINK A #221884001			38,055.35		
51-1182	2021 BOND SINK B #221884002			17,336,36		
51-1183	2021 COI #221884003			.03		
51-1192	2022 PROJECT FUND 247852001			2,305.52		
51-1193	2022 BOND FUND 247852000			79,401.38		
51-1194	2022 BOND FUND 247852002			10,571.83		
51-1311	CUSTOMER ACCOUNTS RECEIVABLE		(23,830.10)		
51-1331	INTEREST RECEIVABLE		(6,565.22)		
			_			
	TOTAL ASSETS					60,941.29
	LIABILITIES AND EQUITY					
	LIABILITIES					
51-2131	ACCOUNTS PAYABLE		(104,335.84)		
	ACCRUED PAYROLL PAYABLE		(18,127,44)		
51-2221	FEDERAL TAX PAYABLE		(4,330.76)		
51-2222	STATES PAYROLL TAXES PAYABLE		(1,605.13)		
51-2223	RETIREMENT PAYABLE		12	122,43		
51-2224	INSURANCE PAYABLE		(16,288.28)		
51-2225	WORKERS COMP PAYABLE			731.53		
			_			
	TOTAL LIABILITIES				(143,833.49)
	FUND EQUITY					
	UNAPPROPRIATED FUND BALANCE:					
	REVENUE OVER EXPENDITURES - YTD	204,774.78				
	NEVEROL OVER EN ENDITOREO - 110	204,774,70				
	BALANCE - CURRENT DATE			204,774.78		
	TOTAL FUND EQUITY					204,774.78
	TOTAL LIABILITIES AND EQUITY					60,941.29

WHITE CITY WATER (DISTRICT) REVENUES WITH COMPARISON TO BUDGET FOR THE 1 MONTHS ENDING JANUARY 31, 2025

		PERIOD ACTUAL	YTD ACTUAL	BUDGET	UNEARNED	PCNT
	REVENUE					
51-3710	METERED SALES - RES CUSTOMERS	289,505.43	289,505.43	4,612,500.00	4,322,994.57	6.3
51-3715	OTHER WATER REVENUES	.00.	.00	2,500.00	2,500.00	.0
51-3720	METERED SALES - COMMERCIAL	3,578.23	3,578,23	92,250.00	88,671.77	3.9
51-3780	LATE CHARGES	2,677.50	2,677.50	40,000.00	37,322.50	6.7
51-3810	MISCELLANEOUS REVENUE	875.00	875,00	10,774.00	9,899.00	8.1
51-3900	INTEREST & DIVIDEND INCOME	15,403.63	15,403.63	50,000.00	34,596.37	30.8
	TOTAL FUND REVENUE	312,039.79	312,039.79	4,808,024.00	4,495,984.21	6.5

WHITE CITY WATER (DISTRICT) EXPENDITURES WITH COMPARISON TO BUDGET FOR THE 1 MONTHS ENDING JANUARY 31, 2025

		PERIOD ACTUAL	YTD ACTUAL	BUDGET	UNEXPENDED	PCNT
	ADMINISTRATION					
51-5100-110	SALARIES & WAGES - EMPLOYEES	25,697.30	25,697.30	581,719.00	556,021.70	4.4
51-5100-111	OVERTIME/ON-CALL	00	.00	1,000.00	1,000.00	.0
51-5100-115	COMPENSATION - TRUSTEES	.00	.00	42,000.00	42,000.00	.0
51-5100-130	BENEFITS	4,658.08	4,658.08	295,062.00	290,403.92	1.6
51-5100-210	DUES & MEMBERSHIPS	557.60	557.60	31,942.00	31,384.40	1.8
51-5100-231	TRAVEL EXPENSES	.00	.00	23,000.00	23,000.00	.0
51-5100-240	OFFICE SUPPLIES	70.68	70.68	10,500.00	10,429,32	.7
51-5100-245	POSTAGE / PRINTING	9,079,58	9,079.58	50,550.00	41,470.42	18.0
51-5100-250	EQUIP. MAINT, CONTRACTS	1,760.41	1,760.41	52,910.00	51,149.59	3.3
51-5100-270	UTILITIES	671.67	671.67	38,040.00	37,368.33	1.8
51-5100-300	BAD DEBT EXPENSE	44.16	44.16	.00	(44.16)	.0
51-5100-310	MISC. PROFESSIONAL SERVICES	2,942.68	2,942.68	137,000.00	134,057.32	2.2
51-5100-311	ACCOUNTING	1,650.00	1,650,00	43,500.00	41,850.00	3.8
51-5100-330	TRAINING REGISTRATIONS	.00.	,00	14,810.00	14,810.00	.0
51-5100-510	INSURANCE - GENERAL LIABILITY	175,00	175.00	65,000.00	64,825.00	.3
51-5100-530	INTEREST EXPENSES	.00	.00	1,056,078.00	1,056,078.00	.0
51-5100-610	BANK / TRUSTEE FEES	.00	.00	27,000.00	27,000.00	.0
51-5100-620	EQUIPMENT REPLACEMENT	407.54	407,54	00	(407.54)	.0
51-5100-622	LITIGATION	.00	.00	3,000.00	3,000.00	.0
51-5100-625	MISC, EXPENSES	.00	,00	8,400.00	8,400,00	.0
51-5100-629	BOARD CONTINGENCY	.00	.00	14,000.00	14,000.00	.0
51-5100-720	BUILDING IMPROVEMENTS/MAINT	462.00	462.00	18,488,00	18,026.00	2.5
51-5100-730	EQUIPMENT	.00	,00	3,200.00	3,200.00	.0
51-5100-740	UNIFORMS	.00	.00	7,750.00	7,750.00	.0
	TOTAL ADMINISTRATION	48,176.70	48,176.70	2,524,949.00	2,476,772.30	1.9
	CAPITAL PROJECTS					
51-5110-751	MAINLINE REPLACEMENTS	.00	.00	580,000.00	580,000.00	.0
51-5110-765	METER REPLACEMENTS	.00	.00	200,000.00	200,000.00	0
	TOTAL CAPITAL PROJECTS	.00	.00	780,000.00	780,000.00	.0

WHITE CITY WATER (DISTRICT) EXPENDITURES WITH COMPARISON TO BUDGET FOR THE 1 MONTHS ENDING JANUARY 31, 2025

		PERIOD ACTUAL	YTD ACTUAL	BUDGET	UNEXPENDED	PCNT
	OPERATIONS					
51-5160-110	SALARIES & WAGES - EMPLOYEES	27,433.84	27,433,84	257,004.00	229,570,16	10.7
51-5160-111	OVERTIME/ON-CALL	2,685.88	2,685.88	25,400.00	22,714.12	10.6
51-5160-130	BENEFITS	6,139.00	6,139.00	159,771.00	153,632.00	3.8
51-5160-210	DUES & MEMBERSHIPS	.00	.00	2,120.00	2,120.00	_0
51-5160-230	VEHICLE MAINTENANCE	.00	.00	34,880.00	34,880.00	.0
51-5160-231	TRAVEL EXPENSES	.00	.00	3,000.00	3,000.00	.0
51-5160-250	REPAIRS & MAINTENANCE SUPPLY	22,086,47	22,086.47	463,200.00	441,113.53	4.8
51-5160-270	UTILITIES	78.12	78.12	441,520.00	441,441.88	.0
51-5160-310	SCADA/WELL MAINTENANCE	.00	.00	21,000.00	21,000.00	.0
51-5160-330	TRAINING & REGISTRATIONS	.00	.00	2,680.00	2,680.00	0
51-5160-620	WATER SAMPLING/TESTING	665,00	665.00	50,000.00	49,335.00	1.3
51-5160-740	EQUIPMENT	.00	.00	42,500.00	42,500.00	.0
	TOTAL OPERATIONS	59,088.31	59,088.31	1,503,075.00	1,443,986.69	3.9
	TOTAL FUND EXPENDITURES	107,265.01	107,265,01	4,808,024.00	4,700,758.99	2.2
	NET REVENUE OVER EXPENDITURES	204,774.78	204,774.78	.00	(204,774.78)	0

Journal	Payee or Description	Date	Check Number	Amount
CD	PAYMENT TECH FEE	01/31/2025	1	1,398.60
CD1	IT NOW MONTHLY BILLING -	01/31/2025	1	10.80
CD1	CASELLE MONTHLY BILLING -	01/31/2025	3	1,438.00
CD	IRS	02/01/2025	5	4,267.80
CD1	FEDERAL EFT TAX DEPOSIT - PAYROLL	01/31/2025	5	4,206.66
CD	IRS	02/01/2025	6	4,759.83
CD	PAYMENT TECH	02/01/2025	7	1,544.08
CD1	URS ACH RETIREMENT DEPOSIT PAYROLL	01/31/2025	7	4,827.18
CD1	FEDERAL EFT TAX DEPOSIT PAYROLL	01/27/2025	9	159.50
CDA	COMCAST CABLE	01/02/2025	30352	128.66
CDA	GREATAMERICA FINANCIAL SERVICES CORPORAT	01/02/2025	30353	255.10
CDA	HOME DEPOT CREDIT SERVICES	01/02/2025	30354	386.09
CDA	ODP BUSINESS SOLUTIONS, LLC	01/02/2025	30355	38.42
CDA	ORS - CHILD SUPPORT SERVICES	01/02/2025	30356	110.77
CDA	RDX, LLC	01/02/2025	30357	462.00
CDA	ROCKY MOUNTAIN POWER	01/02/2025	30358	606.22
CDA	SUNRISE ENGINEERING	01/02/2025	30359	8,563.50
CDA	U.S. BANK NATL ASSOC.	01/02/2025	30360	128,675.93
CDA	WASTE MANAGEMENT OF UTAH, INC	01/02/2025	30361	221.59
CDA	XMISSION	01/02/2025	30362	15.00
CDA	BLUE STAKES OF UTAH 811	01/09/2025	30363	42.30
CDA	CERTIFIED FIRE & SECURITY	01/09/2025	30364	50.00
CDA	CHEMTECH/FORD LABORATORIES	01/09/2025	30365	245.00
CDA	DS ACCOUNTING SERVICES LLC	01/09/2025	30366	1,650.00
CDA	GOTO COMMUNICATIONS, INC.	01/09/2025	30367	453.47
CDA	MATRIXX EXCAVATION, INC - PROJ	01/09/2025	30368	50,180.00
CDA	MATRIXX EXCAVATION, INC.	01/09/2025	30369	4,050.00
CDA	MORETON & COMPANY	01/09/2025	30370	175.00
CDA	PITNEY BOWES GLOBAL FINANCIAL SERVICES	01/09/2025	30371	120.85
CDA	ROCKY MOUNTAIN POWER	01/09/2025	30372	12,669.63
CDA	SANDY CITY CORPORATION	01/09/2025	30373	14.98
CDA	THOMSON REUTERS - WEST	01/09/2025	30374	327.60
CDA	US BANK	01/09/2025	30375	9,667.46
CDA	UTAH STATE TREASURERS OFFICE	01/09/2025	30376	62,508.99
CDA	ALAN L WENERSTROM	01/16/2025	30377	338.81
CDA	CERTIFIED FIRE & SECURITY	01/16/2025	30378	50.00
CDA	COMCAST CABLE	01/16/2025	30379	218.20
CDA	ELISA ROBERTSON	01/16/2025	30380	87.10
CDA	ENBRIDGE	01/16/2025	30381	490.75
CDA	FREEDOM MAILING SERVICE	01/16/2025	30382	2,451.11
CDA	JORDAN VALLEY WATER CONS. DIST	01/16/2025	30383	50.00
CDA	METERWORKS, INC	01/16/2025	30384	150.00
CDA	MOUNTAINLAND SUPPLY DEPT	01/16/2025	30385	1,226.60
CDA	ORS - CHILD SUPPORT SERVICES	01/16/2025	30386	110.77
CDA	STATE OF UTAH FUEL NETWORK	01/16/2025	30387	738.88
CDA	UPPER CASE PRINTING, INC.	01/16/2025	30388	6,213.62
CDA	VERIZON WIRELESS	01/16/2025	30389	377.89
CDA	CHEMTECH/FORD LABORATORIES	01/23/2025	30390	315.00
CDA	JENNIFER DROUBAY	01/23/2025	30391	41.94
CDA	JOHN T RECKE	01/23/2025	30392	52.50
CDA	MARK McCLELLAN	01/23/2025	30393	30.24
CDA	MARK STUBLER	01/23/2025	30394	16.37
CDA	MELISSA HANSEN	01/23/2025	30395	55.48
CDA	METERWORKS, INC	01/23/2025	30396	19,258.10
CDA	ODP BUSINESS SOLUTIONS, LLC	01/23/2025	30397	70.68
CDA	PEHP GROUP INSURANCE	01/23/2025	30398	369.40
CDA	PEHP INSURANCE - HEALTH & DENTAL	01/23/2025	30399	16,940.91
CDA	WASATCH FRONT WASTE & RECYCLING	01/23/2025	30400	58.50

Journal	Payee or Description	Date	Check Number	Amount
CDA	ZACHARY ZUNDEL	01/23/2025	30401	36.13
CDP	Dean-Kimball, Susan A	01/31/2025	30402	433.26
CDA	ASHTON, PAUL H.	01/30/2025	30403	622.54
CDA	CHEMTECH/FORD LABORATORIES	01/30/2025	30404	105.00
CDA	CHRIS MCDONALD	01/30/2025	30405	1,832.65
CDA	DOUANGTA SENGPRASEUT	01/30/2025	30406	43.00
CDA	GREATAMERICA FINANCIAL SERVICES CORPORAT	01/30/2025	30407	211.61
CDA	HOME DEPOT CREDIT SERVICES	01/30/2025	30408	149.65
CDA	MATRIXX EXCAVATION, INC.	01/30/2025	30409	13,107.50
CDA	MOUNTAINLAND SUPPLY DEPT	01/30/2025	30410	1,570.07
CDA	MUNIR MERCHANT	01/30/2025	30411	30.00
CDA	ORS CHILD SUPPORT SERVICES	01/30/2025	30412	110,77
CDA	PEHP - LTD PROGRAM	01/30/2025	30413	539,88
CDA	RDX, LLC	01/30/2025	30414	462.00
CDA	U.S. BANK NATL ASSOC.	01/30/2025	30415	131,264.55
CDA	UPPER CASE PRINTING, INC.	01/30/2025	30416	294.00
CDA	UTAH STATE TAX COMMISSION VERIZON WIRELESS	01/30/2025	30417	4,825.00
CDA	POSITION OF THE POSITION OF TH	01/30/2025	30418	78.12
CDA	XMISSION PUBLICATION TOTAL	01/30/2025	30419	15.00
CDP	DIRECT DEPOSIT TOTAL	01/03/2025	92201	21,984.00
CDP	DIRECT DEPOSIT TOTAL	01/17/2025	92202	20,399.92
CDP	DIRECT DEPOSIT TOTAL	01/31/2025	92203	22,176.87
CDP	Ashton, Paul H - DIR DEP	01/03/2025	1032501	.00
CDP	Bowles, Daniel S DIR DEP	01/03/2025	1032502	.00
CDP	Cardenaz, Phillip S DIR DEP	01/03/2025	1032503	.00
CDP	Cutler, Cody - DIR DEP	01/03/2025	1032504	.00
CDP	Flint, Paulina - DIR DEP	01/03/2025	1032505	.00
CDP	GUZMAN,MISHELL - DIR DEP	01/03/2025	1032506	.00
CDP	Johansen, Robert - DIR DEP	01/03/2025	1032507	.00
CDP	Johnson, Ryan R DIR DEP	01/03/2025	1032508	-00
CDP	Lucas, James B DIR DEP	01/03/2025	1032509	.00.
CDP	Peterson, lan - DIR DEP	01/03/2025	1032510	.00
CDP	Seiger-Webster, Christy M - DIR DEP	01/03/2025	1032511	.00
CDP	Teran, Madison - DIR DEP	01/03/2025	1032512	.00
CDP	True, Garry - DIR DEP	01/03/2025	1032513	.00
CDP	Winger, David S DIR DEP	01/03/2025	1032514	.00
CDP	Ashton, Paul H - DIR DEP	01/17/2025	1172501	.00
CDP	Bowles, Daniel S DIR DEP	01/17/2025	1172502	.00
CDP	Cardenaz, Phillip S DIR DEP	01/17/2025	1172503	.00
CDP	GUZMAN,MISHELL - DIR DEP	01/17/2025	1172504	.00
CDP	Johnson, Ryan R DIR DEP	01/17/2025	1172505	.00
CDP	Lucas, James B DIR DEP	01/17/2025	1172506	.00
CDP	Peterson, lan - DIR DEP	01/17/2025	1172507	.00
CDP	Teran, Madison - DIR DEP	01/17/2025	1172508	.00
CDP	Winger, David S DIR DEP	01/17/2025	1172509	.00
CDP	Ashton, Paul H - DIR DEP	01/31/2025	1312501	.00
DP	Bowles, Daniel S DIR DEP	01/31/2025	1312502	.00
DP				
DP	Cardenaz, Phillip S DIR DEP	01/31/2025	1312503	.00
	GUZMAN,MISHELL - DIR DEP	01/31/2025	1312504	.00
DP	Johnson, Ryan R DIR DEP	01/31/2025	1312505	.00
DP	Lucas, James B DIR DEP	01/31/2025	1312506	.00
DP	Peterson, Ian - DIR DEP	01/31/2025	1312507	.00
DP	Teran, Madison - DIR DEP	01/31/2025	1312508	.00
DP	Winger, David S DIR DEP	01/31/2025	1312509	.00
Gra	nd Totals:		-	574,235.38

Page: 1 Feb 12, 2025 1:59PM

Report Criteria:

Includes the following check types: Manual, Payroll, Supplemental, Termination, Void Includes unprinted checks

Pay Period Date	Journal Code	Check Issue Date	Check Number	Payee	Payee ID	Description	GL Account	Amount	D
01/26/2025	PC	01/31/2025	30402	Dean-Kimball, Susan A	22		51-1111	433,26-	_
01/12/2025	PC	01/17/2025	1172501	Ashton, Paul H	86		51-1111	3,760.68-	D
01/12/2025	PC	01/17/2025	1172502	Bowles, Daniel S.	30		51-1111	2,538.85-	. D
01/12/2025	PC	01/17/2025	1172503	Cardenaz, Phillip S.	40		51-1111	1,933.48-	. D
01/12/2025	PC	01/17/2025	1172504	GUZMAN,MISHELL	43		51-1111	1,465.90-	. D
01/12/2025	PC	01/17/2025	1172505	Johnson, Ryan R.	47		51-1111	3,168.79-	. D
01/12/2025	PC	01/17/2025	1172506	Lucas, James B.	52		51-1111	2,595.47-	D
01/12/2025	PC	01/17/2025	1172507	Peterson, lan	54		51-1111	1,456.92-	. D
01/12/2025	PC	01/17/2025	1172508	Teran, Madison	48		51-1111	1,533.91-	. D
01/12/2025	PC	01/17/2025	1172509	Winger, David S.	70		51-1111	1,945.92-	. D
01/26/2025	PC	01/31/2025	1312501	Ashton, Paul H	86		51-1111	3,911.30-	. D
01/26/2025	PC	01/31/2025	1312502	Bowles, Daniel S.	30		51-1111	3,560.33-	. D
01/26/2025	PC	01/31/2025	1312503	Cardenaz, Phillip S.	40		51-1111	2,263.61-	. D
01/26/2025	PC	01/31/2025	1312504	GUZMAN,MISHELL	43		51-1111	1,796,03-	. D
01/26/2025	PC	01/31/2025	1312505	Johnson, Ryan R.	47		51-1111	3,188.28-	D
01/26/2025	PC	01/31/2025	1312506	Lucas, James B.	52		51-1111	2,781.88-	. D
01/26/2025	PC	01/31/2025	1312507	Peterson, lan	54		51-1111	1,627.34-	. D
01/26/2025	PC	01/31/2025	1312508	Teran, Madison	48		51-1111	1,213.24-	D
01/26/2025	PC	01/31/2025	1312509	Winger, David S.	70		51-1111	1,834.86-	. D
02/09/2025	PC	02/14/2025	2092501	Ashton, Paul H	86		51-1111	3,760.68-	. D
02/09/2025	PC	02/14/2025	2092502	Bowles, Daniel S.	30		51-1111	1,937.19-	D
02/09/2025	PC	02/14/2025	2092503	Cardenaz, Phillip S.	40		51-1111	1,933.48-	D
02/09/2025	PC	02/14/2025	2092504	Cutler, Cody	150		51-1111	410.63-	· D
02/09/2025	PC	02/14/2025	2092505	Flint, Paulina	80		51-1111	403,20-	. D
02/09/2025	PC	02/14/2025	2092506	GUZMAN,MISHELL	43		51-1111	1,465.90-	D
02/09/2025	PC	02/14/2025	2092507	Johansen, Robert	130		51-1111	378.20-	. D
02/09/2025	PC	02/14/2025	2092508	Johnson, Ryan R.	47		51-1111	3,168.79-	· D
02/09/2025	PC	02/14/2025	2092509	Lucas, James B.	52		51-1111	2,595,47-	. D
02/09/2025	PC	02/14/2025	2092510	Peterson, lan	54		51-1111	1,645,73-	D
02/09/2025	PC	02/14/2025	2092511	Seiger-Webster, Christy M	140		51-1111	410.63-	D
02/09/2025	PC	02/14/2025	2092512	Teran, Madison	48		51-1111	1,590.51-	D
02/09/2025	PC	02/14/2025	2092513	True, Garry	120		51-1111	405.63-	D
02/09/2025	PC	02/14/2025	2092514	Winger, David S.	70		51-1111	2,009.02-	D
Grand 1	Totals:							65,125.11-	
			33						

Registration Opens (Certification Classes Only)



CONFERENCE AT-A-GLANCE SCHEDULE

.4 CEU Hours

(Water, Wastewater)

TUESDAY, FEBRUARY 25

MONDAY, FEBRUARY 24

12:00 pm

1:00 pm-5:00 pm Water, Wastewater, Cross Connection Certification Classes

7:00 am-5:00 pm Exhibitor Set-up 7:30 am Registration Opens

7:30 am-8:30 am Light Breakfast (North Lobby) 8:30 am-3:00 pm Golf Scramble (Sunbrook Golf Course)

8:30 am-11:45 am Regular Conference In-Depth Training Sessions

Water, Wastewater, Cross Connection Certification Classes 8:30 am-11:45 am

11:45 am-1:00 pm Lunch (Garden Room, Ballroom E)

1:00 pm-Dusk Sporting Clay Event (Purgatory Clay Sports, Hurricane) 1:00 pm-4:15 pm Regular Conference In-Depth Training Sessions 1:00 pm-4:15 pm Cross Connection Certification Classes

Water and Wastewater Certification Classes 1:00 pm-5:00 pm

.6 CEU Hours

(Water, Wastewater, Cross Connection)

WEDNESDAY, FEBRUARY 26

7:30 am **Registration Opens** 7:30 am **Exhibit Hall OPENS**

7:30 am-9:00 am Light Breakfast (Exhibit Hall)

Water, Wastewater, Cross Connection Certification Classes 8:00 am-11:30 am

9:00 am-11:30 am Regular Conference Training Sessions

11:30 am-1:00 pm Lunch (Exhibit Hall)

1:00 pm-2:15 pm Keynote Session (Garden Room) 2:30 pm-3:30 pm Cross Connection Certification Classes

Water and Wastewater Certification Classes 2:30 pm-4:30 pm

2:30 pm-6:00 pm Women Working in Water (Sunbrook C and Smash Labs)

.5 CEU Hours

(Water, Wastewater)

THURSDAY, FEBRUARY 27

7:30 am Registration Opens 7:30 am **Exhibit Hall OPENS**

7:30 am-9:00 am Light Breakfast (Exhibit Hall)

9:00 am Drinking Water Board Meeting (Garden Room)

9:00 am-11:30 am Regular Conference Training Sessions

9:00 am-11:30 am Water, Wastewater, Cross Connection Certification Classes

11:30 am-1:00 pm Lunch (Exhibit Hall)

Exhibit Hall CLOSED/Exhibit Breakdown 1:00 pm 1:00 pm-2:00 pm Regular Conference Training Sessions

1:00 pm-2:00 pm Water, Wastewater, Cross Connection Certification Classes 2:15 pm-3:45 pm Voting Membership and Awards Meeting (Garden Room)

.5 CEU Hours

(Water, Wastewater)

FRIDAY, FEBRUARY 28

.3 CEU Hours

(Water, Wastewater)

7:30 am **Registration Opens**

7:30 am-8:30 am Light Breakfast (North Lobby)

8:30 am-12:00 pm EXAMS - Water, Wastewater, Cross Connection Control

8:30 am-12:00 pm Regular Conference Training Sessions 12:00 pm Dart Throw Prize Drawings (Garden Room)



THE 2025 UTAH WATER USERS WORKSHOP

March 17-19, 2025

The Dixie Center, St. George, Utah

http://conference.usu.edu/uwuw

GENERAL SESSIONS

A. WATER OUTLOOK

Glen Merrill—National Weather Service
Jordan Clayton—Natural Resources Conservation Service

B. GREAT SALT LAKE UPDATE

Brian Steed—Great Salt Lake Commission

WORKSHOP SESSIONS

WATER RIGHTS

- 1. State Engineer Update-Teresa Wilhelmsen
- 2. Adjudication Update-Chase McDonald
- 3. Utah Dam Safety Update-Everett Taylor
- Water Rights Hydroinformatics Update—Jared Manning & Jeff Horseburgh
- 5. Water Rights Applications & Records Update—Eric Jones
- 6. Measurement & Telemetry-Nathan Moses
- 7. Groundwater Management Programs—Jim Reese
- 8. Ag Water Depletion Methods-Burdette Barker
- Gap Analysis—Infrastructure & Gaging—Beth Neilson & Blake Bingham
- 10. Utah Lake Authority Update-Luke Peterson
- 11. Water Right Legal Update—Mike Fergusen

LEGAL & LEGISLATIVE ISSUES

- 12 Public Trust Update-Mike Bagley
- Colorado River Authority of Utah—Gene Shawcroft & Amy Haas
- 14. Stream Access Update-Charles Lyons
- 15. Legislative Update—Jeffry Gittins

WATER RESOURCES

- 16. Water Resources Update—Candice Hasenyager
- 17. Property Taxes & Water-Dave Robertson
- Decoupling Water Demand & Population Growth—Todd Stonely
- Function & Purpose of State Water Commissioners—Jacob Olsen
- Assessing a Social Value of Water in ASR Projects—Jeffrey Davis
- Long-Term Landscape & Water Quality Trends in the Upper Colorado River Basin—Christine Rumsey
- 22. New Water Planners (SB-76) Panel
- 23. Agency Funding Options for Water Projects-Panel
- Groundwater Assessment of Cache Valley Using Modern Tracing Techniques—Eric Humphrey
- 25. WCWCD Risk Assessment of Four High Hazard Dams—John Prettyman, Abby Repko & Whit Bundy
- 26. USBR Hyrum Dam Spillway Project—Ryan Luke
- 27. Great Salt Lake Integrated Plan-Laura Vernon
- 28. WCWCD Proposed Water Reuse Project-WCWCD

TECHNOLOGY & INOVATION

- 29. Cyber Security State Plan-Tom McOmie
- 30. Secondary Water Metering Update—Shalaine DeBernardi
- 31. AIS Update on Invasive Species-Bruce Johnson
- Declining Groundwater Levels in Southern Utah County-Lessons Learned—Fritz Doster
- 33. Utah Flux Network Progress Update-Paul Inkenbrant
- USU-Utah Growing Water Smart—Kelly Kopp
- 35. USU Studies—Wildfire Risks to Water Infrastructure— Patrick Belmont & Daniella Hirschfield

- Where's the Data? USGS & Water Rights—David Jones & Ryan Rowland
- 37. Replacing Aqueducts on the Wasatch Front—Chris Elison
- 38. \$1B Investment in the Future: Nebo Water Project—Roger Pearson
- Three Decades—CUP Completion Act—Brad Perkins & Paul Christensen
- Building Relationships Between Cities & Dists.—Bruce Ward & Norm Beagley
- 41. From Steel Production to Water Supply/CWP—Shaun Hilton & Mike Whimpey
- 42. Endangered Species Update-Sarah Seegert
- 43. Department of Natural Resources Update-Joel Ferry
- GSL Water Transactions & Wetlands Projects—Marcelle Shoop & Adam Wickling

WATER QUALITY

- 45. Division of Drinking Water Update-Russell Seeley
- 46. Division of Water Quality Update-John Mackey
- Great Salt Lake Water Quality Update Hugh Hurlow & Emily Jainarain
- 48. Water Quality Research Update-Sarah Page
- Detecting Cyanotoxin Producing Genes in Algal Blooms— Peerzada Madany
- 50. Drinking Water Source Protection Review-Melissa Noble
- 51. BYU Water Sustainability Research—Rob Sowby
- 52. Cancelled

AGRICULTURE

- USU Extension-Meet With Irrigation Canal Operators-Burdette Barker, Matt Yost & Mirella Ortiz
- 54. Ag Water Optimization & Efficiency Project—Hannah Freeze
- 55. Ag Nutrient & Soil Mgmt.-Katie Ottmann & Tony Richards
- 56. UDAF Conservation Programs Update—Panel
- 57. Ag Drip Irrigation Programs-Burdette Barker & Matt Yost
- 58. Canal Company Admin. & Board Support-Tamara Shafer
- Instituting a Groundwater Mgmt. Plan—Steve Jones & Derek Bruton
- 60. Minimizing Canal Company Liabilities—Darrell Child
- 61. Updating Utah's State Water Plan
- 62. Update on Utah Watershed Councils-Carly Payne

GUEST PROGRAM

63. To be Determined

Note: The Utah Division of Water Rights will be hosting all day water rights consultation sessions throughout the conference for anyone interested. This event will be in the Lions Den room near the lobby.

UTAH WATER USERS WORKSHOP MEETING SCHEDULE

Monday, March 17, 2025

8:00 am Golf Tournament (To be determined)

4:00 pm Mountain Bike Ride (Bear Claw Poppy Trail) and Dinner in the Desert

2:00-7:00 pm Registration for Workshop in the lobby of the Dixie Center

Tuesday, March 18, 2025

7:00 am-1:30 pm Registration for Workshop
7:30-8:30 am Continental Breakfast

8:30-8:35 am Welcome – Utah Water Users Association – Mike Davis, Garden Room

8:35-9:35 am General Session A—Water Outlook—Garden Room

9:35-10:00 am Break—Refreshments in Vendor Exhibit Hall

	Ballroom A	Ballroom C	Ballroom E	Ballroom F	Sunbrook A/B	Entrada B/C	Auditorium	Garden Room
10:00-10:45 am	17	29	15	47	54	21	63	1
11:00-11:45 am	2	12	23	18	30	41	63	16
12:00-1:00 pm	Lunch Buff	et in the Ex	hibitors Hal	п				
1:00 -1:45 pm	5	22	28	46	31	56	35	45
2:00-2:45 pm	3	13	24	32	39	48	57	43
3:00-3:30 pm	Break -Refr	eshments in	Vendor Exhil	bit Hall				
3:30-4:15 pm	4	19	20	34	40	58	59	42
4:30-6:00 pm	53 USU Ext	ension—Mee	t with Irrigati	ion Canal Op	erators			
4:30-5:00 pm	UTAH WAT Officers—Su		ASSOCIATI	ON ANNUAL	. BUSINESS M	EETING —fina	ncial report & e	lection of

Wednesday, March 19, 2025

7:30-9:00 am Continental Breakfast & Registration for Workshop

9:00-10:00 am General Session B—Awards and Great Salt Lake Update — Garden Room

10:00-10:30 am Break—Refreshments in Vendor Exhibit Hall

	Ballroom A	Ballroom C	Ballroom E	Ballroom F	Sunbrook A/B	Entrada B/C	Auditorium	Garden Room
10:30-11:15 am	6	14	25	38	36	44	10	
11:30-12:15 pm	8	26	37	49	60	62	33	55
<i>12:30-1:15</i> pm	7	9	11	27	50	51	61	